

Key to Planning Maps

Management Areas



Industrial



Commercial



Residential



Rural



Settlement

Overlay




Future Industrial



Future Residential

Water Features



Water Catchment
(For information only)



Water Body

Notations



Designations



Significant Natural Area



Heritage Site




Reserve Site



Designation Areas

Other Features

 Gas Pipeline (HPG)

 Railway Lines


 Transmission Lines

 Urban Buffer Area

 Parcel Boundary


 District Boundary

 Formed Roads

 Unformed Roads

 Dairy Factory Noise Boundary

(Refer Appendix 17)

 Covenant Areas

 Forest Parks